LANDFILL DRONES

HOW TO IMPROVE LANDFILL CAPACITIES

EARLY DRONES



DJI PHANTON 4 PRO

A COST EFFECTIVE PLATFORM




DRONE USES

- AERIAL PHOTOS
- -TOPOGRAPHIC MAPPING
- VOLUMETRICS
- CONSTRUCTION INSPECTION
- HISTORICAL DOCUMENTATION


AERIAL PHOTOS

A PICTURE IS WORTH A THOUSAND WORDS



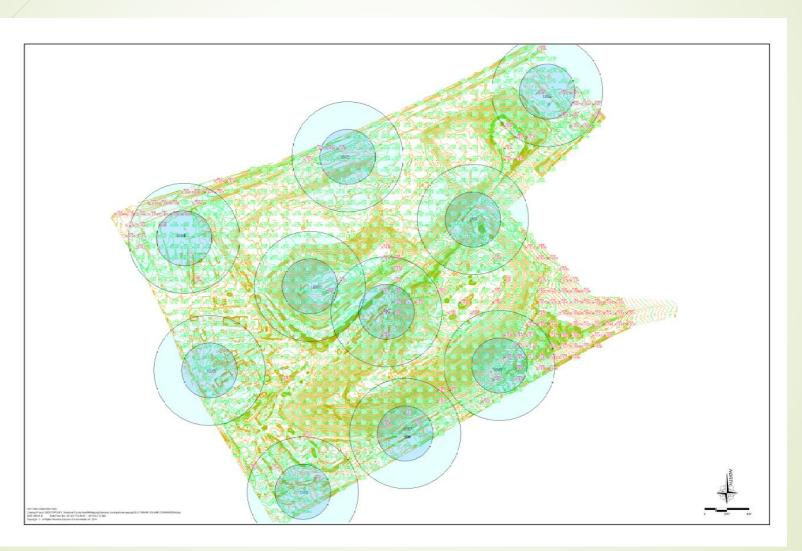
TOPOGRAPHIC MAPPING

AS A ROUTINE TOOL

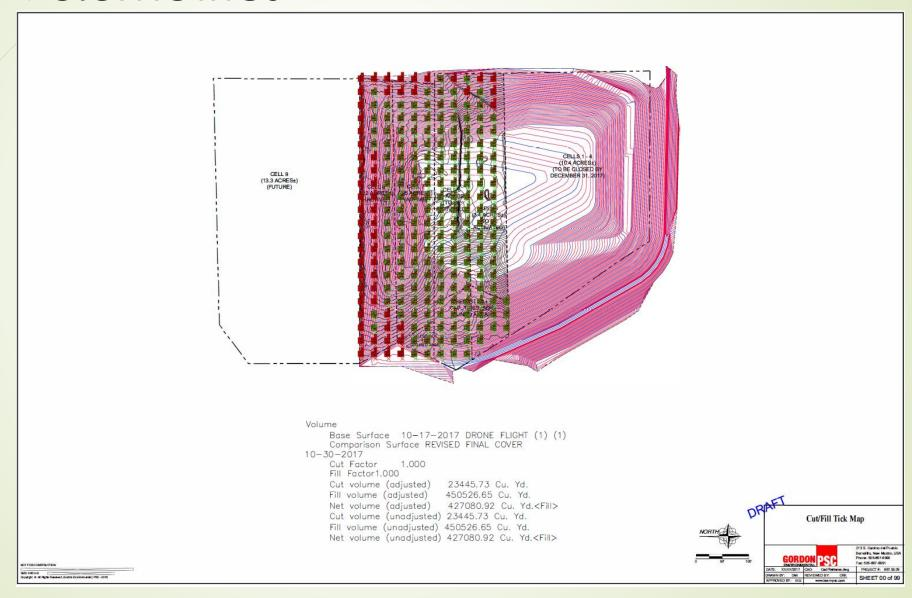


TOPOGRAPHIC MAPPING

A CONFIRMATION OF NATIONAL MAP ACCURACY STANDARDS




Volumetrics



CONSTRUCTION INSPECTION

IDENTIFYING PANEL INSTALLATION AND TESTING




HISTORICAL DOCUMENTATION

WHERE WE STARTED



HISTORICAL DOCUMENTATION

CONSTRUCTION PROGRESS



HISTORICAL DOCUMENTATION

PROJECT COMPLETION



WHAT ARE YOUR EXPERIENCES?